Noise in Europe

2015 overview of policy-related data





April 2016



The Environmental Noise Directive (END) requires EU Member States to assess exposure to noise from key transport and industrial sources with two initial reporting phases: 2007 and 2012. Where the recommended thresholds for day and night indicators are exceeded, action plans are to be implemented. This country fact sheet presents key statistics related to END assessments as reported to EEA by 30th June 2015 for the two key END indicators: L_{den} (day evening and night exposure) and L_{night} (night time exposure). Where possible this is presented for second round assessments reported in 2012. Trends are presented as the change in exposure from 2007 to 2012, for comparable sources only.



SWITZERLAND

	END noise sources			
Number of agglomerations	13			
Major roads	592	26 km		
Major railways	2377 km			
Number of major airports		3		
Name of major airports	EuroAirport Basel–Mulhouse–Freibu Geneva Cointrin Airport Zurich Airport			
Name of agglomerations and number of inhabitants	Baden-Brugg Basel Bern Fribourg Geneva Lausanne Lucerne Lugano Olten-Zofingen St. Gallen Winterthur Zug Zurich	102963 521396 330865 207612 134972 109147 149592 136956 106560		

Trends on noise exposure 2007 - 2012

Trends on noise exposure show, for both implementation rounds:

- For agglomerations: the relative value of people exposed to more than 55 dB L_{den} and to more than 50 dB L_{night} due to different noise sources (values are expressed in %).
- For major airports: total number of people exposed to more than 55 dB L_{den} and to more than 50 dB L_{night} (values are expressed in real numbers).

Major airports:

	L _{den}		L_{night}	
	First round	Second round	First round	Second round
Data for first round provided for the whole country, so trends cannot be derived for single entities	N/D	N/D	N/D	N/D

Agglomerations:

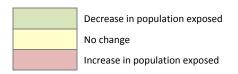
Airports	L_{den} L_{night}			-night
(values in %)	First round	Second round	First round	Second round
Data for first round provided for the whole country, so trends cannot be derived for single entities	N/D	N/D	N/D	N/D

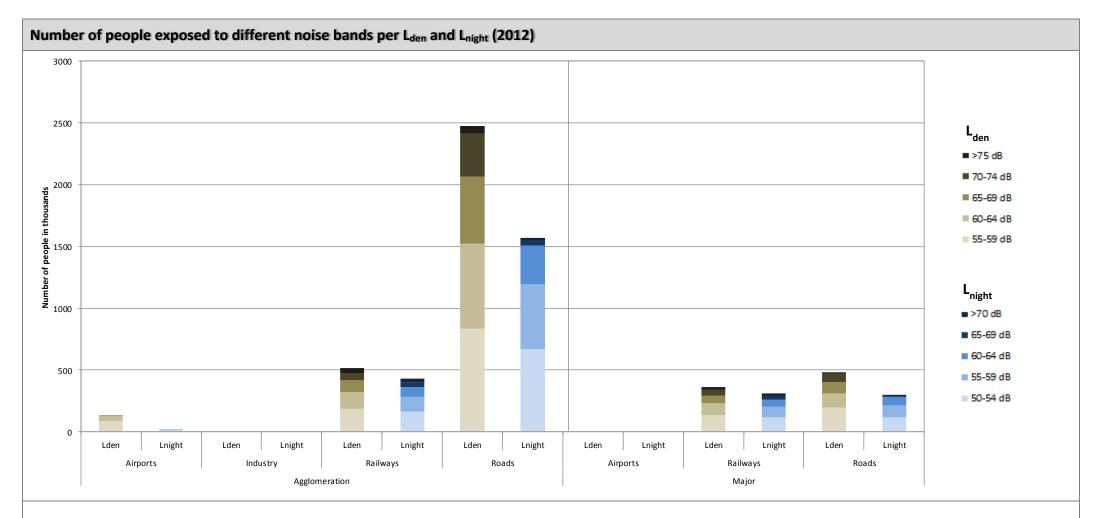
Industry	L _{den}		L_{night}	
(values in %)	First round	Second round	First round	Second round
Data for first round provided for the whole country, so trends cannot be derived for single entities	N/D	N/D	N/D	N/D

Railways	L _{den}		L _{night}	
(values in %)	First round	Second round	First round	Second round
Data for first round provided for the whole country, so trends cannot be derived for single entities	N/D	N/D	N/D	N/D

Roads	L_{den} L_{night}			L _{night}
(values in %)	First round	Second round	First round	Second round
Data for first round provided for the whole country, so trends cannot be derived for single entities	N/D	N/D	N/D	N/D

N/D: Data not provided or unsuitable for deriving trends (e.g. data reported for only one round)



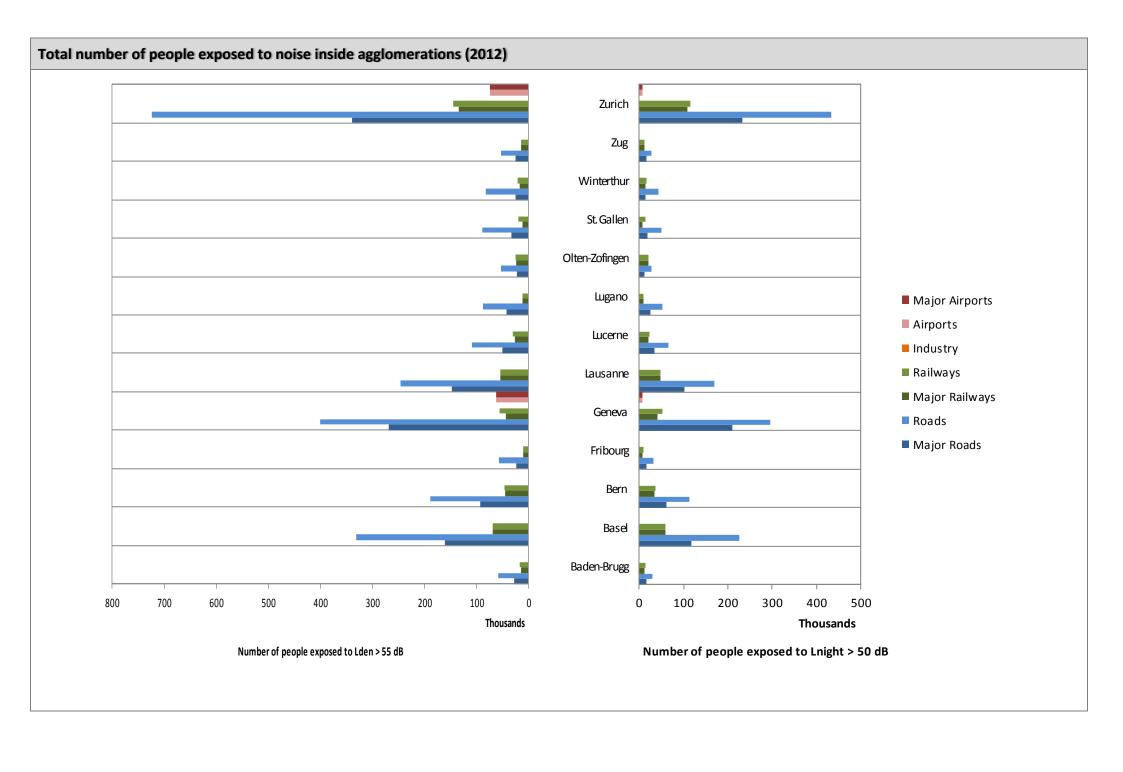


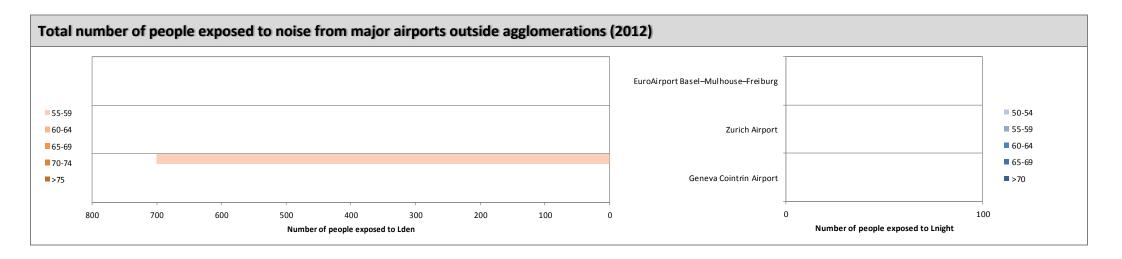
Data not provided for industrial noise in 13 agglomerations. Data not provided for major airports.

Data relating to END mandatory noise contour maps (2012)

	Major roads	Major railways	Major airports
Country area (km²)	41489.24	41489.24	41489.24
Km of noise sources	5925.64	2377.14	N/A
Area of contour map in the 55-65 dB L _{den} band (in km²)	858.75	444.74	0.58
Share of area of contour map in the 55-65 dB L _{den} band per km of noise source reported	0.14	0.19	N/D
Percentage of the country area occupied by contour maps in the 55-65 dB L _{den} band (in %)	2.07	1.08	0.00
Area of contour map with more than 65 dB L _{den} (in km ²)	411.53	226.43	0.08
Share of area of contour map with more than 65 dB L _{den} per km of noise source reported	0.07	0.10	N/D
Percentage of the country area occupied by contour maps with more than 65 dB L _{den} (in %)	0.99	0.55	0.00

^{*}N/A: Not applicable. N/D: No data in suitable format to perform the spatial analysis





For futher information please consult the full noise in Europe report at www.eea.europa.eu/themes/noise or visit the Noise Observation & Information Service for Europe at http://noise.eionet.europa.eu/themes/noise or visit the Noise Observation & Information Service for Europe at http://noise.eionet.europa.eu/themes/noise or visit the Noise Observation & Information Service for Europe at http://noise.eionet.europa.eu/themes/noise or visit the Noise Observation & Information Service for Europe at http://noise.eionet.europa.eu/themes/noise or visit the Noise Observation & Information Service for Europe at http://noise.eionet.europa.eu/themes/noise or visit the Noise Observation & Information Service for Europe at http://noise.eionet.europa.eu/themes/noise or visit the Noise Observation & Information Service for Europe at http://noise.eionet.europa.eu/themes/noise or visit the Noise Observation & Information Service for Europe at <a href="http://noise.europa.eu