


8th Environment Action Programme

Greenhouse gas emissions from land use, land use change and forestry in Europe





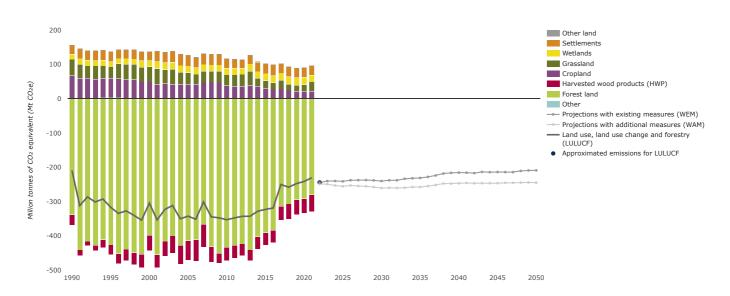
Greenhouse gas emissions from land use, land use change and forestry in Europe

Published 24 Oct 2023

🔝 > Analysis and data > Indicators > Greenhouse gas emissions from land ...

The land use, land use change and forestry (LULUCF) sector plays a key role in achieving the EU's goal of zero net emissions by 2050. LULUCF activities removed net 230 metric tonnes of CO_2 equivalent (Mt CO_2 e) from the atmosphere in 2021, equal to 7% of the EU's annual greenhouse gas emissions. Removals are estimated to increase to 244Mt CO_2 e in 2022. The LULUCF Regulation sets an EU-level net removal target of 310Mt CO_2 e by 2030. Based on Member State projections submitted in 2023, the current implemented and planned measures will not suffice to meet the target, falling short by 50 Mt CO_2 e.

Figure 1. EU emissions and removals of the LULUCF sector by main land use category



Source: EEA.



The EU aims to be climate neutral by 2050, as set out in the European Green Deal^[1]. Achieving this depends on not only a reduction in emissions, but also an increase in CO_2 removals from the atmosphere. The land use, land use change and forestry (LULUCF) sector has the potential to contribute by removing CO_2 from the atmosphere.

The LULUCF Regulation^[2] sets an EU-level net removal target of 310Mt CO₂e by 2030, with national targets for each Member State. In 2021, the EU's LULUCF sector accounted for the net removal of 230Mt CO₂e, equal to 7% of the EU's total greenhouse gas emissions and it is estimated to account for 244 Mt CO₂e in 2022. Overall, CO₂e removals have decreased in the past 10 years, mainly as a result of increased harvest of wood as well as lower sequestration of carbon by ageing forests in some Member States. Natural disturbances (e.g. wind throws, forest fires, droughts) cause inter-annual variations, and their increasing frequency has likewise been negatively affecting long-term trends. To a lesser extent, a decreased rate of net forest area gain has also contributed to the reduction in removals. Cropland, grassland, wetland and settlements are sources of LULUCF emissions at EU level, with soils containing large proportions of organic matter (mainly peat) accounting for a large proportion of these emissions, although such "organic soils" are only found in wetter and colder parts of Europe.

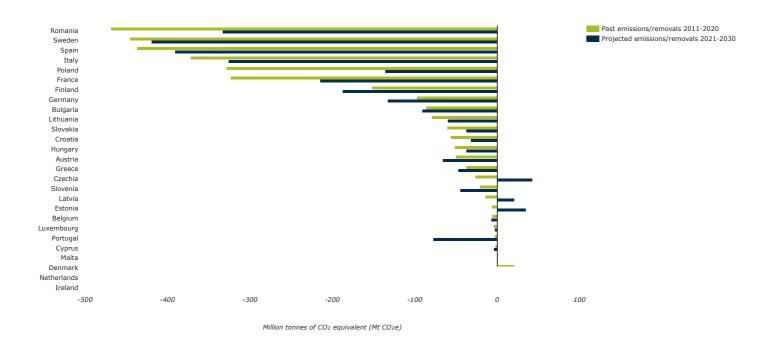
Member State projections submitted in 2023 suggest that net removals will decrease at EU level, from an average of 314Mt CO_2e per year in 1990-2020 to 226Mt CO_2e in 2021-2050. Additional measures reported by Member States are expected to increase average net removals in 2021-2050 (11% compared to existing measures scenario). The projections show that for 2030 net removals of 240Mt CO_2e are expected with existing measures and 260Mt CO_2e with planned additional measures. This means at present, the EU is not, on track to meet the 2030 net removal target of 310Mt CO_2e .

This target entered into force in May 2023 and some countries may have not began establishing the requisite measures and reflect these in their projections.

However, discounting preliminary 2022 data, the last 10-year trend has consistently pointed in the wrong direction. There is, therefore, a need to both reverse the trend as well as to accelerate in the right direction. This requires significantly more ambitious removal measures to be implemented in the coming years.

Some measures with additional mitigation potential are increased afforestation, decreased deforestation, improved forest management, fallowing of histosols, improved crop rotation and improved grassland management. However, for many of the measures there is a challenge with the time lag between when a mitigation measure is implemented and the results.

Figure 2. Comparison of cumulative historical and projected Land Use, Land Use Change and Forestry (LULUCF) emissions and removals per Member State



Source: EEA.

Data used in the graph

Country	Past emissions/removals 2011-2020	Projected emissions/removals 2021-2030
Romania	-468.8	-333.3
Sweden	-445.2	-419.7
Spain	-437.1	-390.9
Italy	-372.4	-326.1
Poland	-328.6	-136
France	-323.2	-215
Finland	-152.1	-187.5
Germany	-97.4	-132.8
Bulgaria	-86.5	-90.7
Lithuania	-78.9	-59.5
Slovakia	-60.2	-37.7
Croatia	-56.2	-31.8
Hungary	-51	-37.4
Austria	-50	-66.4

Country	Past emissions/removals 2011-2020	Projected emissions/removals 2021-2030
Greece	-37.9	-47.6
Czechia	-26.9	42.9
Slovenia	-21.4	-44.8
Latvia	-14	20.9
Estonia	-6.5	35.1
Belgium	-6.1	-7.4
Luxembourg	-3.9	-3.4
Portugal	-3.3	-78.1
Cyprus	-2.9	-3.8
Malta	0	0.1
Denmark	21	40.4
Netherlands	49.7	39.3
Ireland	62.5	87.2



Among the EU Member States, Romania, Sweden, Spain, Italy, Poland, and France were responsible for the largest cumulative net removals from the LULUCF sector in the past 10 years, contributing to approximately 87% of the EU's LULUCF sink.

Although these countries are expected to remain large contributors, all project a reduction in removals in the coming decade. On the other hand, Finland, Germany, Bulgaria, Austria, Greece, Slovenia, Belgium, Portugal and Cyprus project increasing cumulative removals in the next decade. Czechia, Latvia, Estonia and Malta however, project a reversal in the trend for net removals from the LULUCF sector, with the sector expected to shift from net removals to net emissions in these countries. The LULUCF sectors in Denmark, the Netherlands and Ireland were a net source of emissions in the past decade and are projected to remain so in the coming decade.

∨ Supporting information

Definition

Land use categories

- Forest land: land areas covered by forests and woody vegetation as defined by the national forest definition. Forest land areas can be temporarily without trees if harvest or storms occurred and if trees will re-grow on this land area.
- Cropland: cropped land including orchards, vineyards or agro-forestry systems if the woody vegetation falls below the thresholds of the national forest definition.
- Grassland: rangelands, pastures or grassland. Woody vegetation on grassland is included if the woody vegetation falls below the thresholds of the national forest definition.
- Wetlands: areas covered or saturated by water for all or part of the year such as peatlands or water reservoirs.
- · Settlements: areas with human settlements or infrastructure.

• Other lands: bare soil, rock, ice and land that does not fall in the other categories above.

 CO_2 equivalent. There are three greenhouse gases relevant for the LULUCF sector: carbon dioxide (CO_2), methane (CH_4), and nitrous oxide (N_2O). CO_2 equivalent is a common unit that allows these different gases to be added up based on their warming potential. Following the IPCC 5th Assessment report and as agreed for the Paris agreement, 1 ton CH_4 = 28 ton CO_2 equivalent, 1 ton N_2O = 265 ton CO_2 equivalent and 1 ton CO_2 = 1 ton CO_2 equivalent.

Organic soils and mineral soils. Organic soils are soils with a high carbon content while the rest is mineral soils. In the EU only 8% of the soils are organic soils according to the GHG inventories. Due to the higher carbon content, organic soils have generally higher emissions than mineral soils.

Methodology

Methodology for indicator calculation

Historical and projected emissions estimates from all 27 EU Member States and aggregated for the EU-27 were obtained from the publicly available databases published by the EEA based on official submissions by the Member States.

For individual Member State emissions and removals, the cumulative 10-year LULUCF total for 2011-2020 and the projected 10-year LULUCF total for 2021-2030 for the 'with existing measures' scenario are shown.

The latest available version of the historical inventory and projected emissions were used to compile the indicator, but it should be noted that this may introduce slight inconsistencies between the historical and projected emissions, if projections for some Member States are not based on the latest inventory data submitted and recalculations have been made.

Methodology for gap filling

No methodology for gap filling has been specified.

Policy/environmental relevance

This indicator is a headline indicator for monitoring progress towards the 8th Environment Action Programme (8th EAP). It contributes mainly to monitoring aspects of the 8th EAP priority objective Article 2a. that shall be met by 2030: 'swift and predictable reduction of greenhouse gas emissions and, at the same time, enhancement of removals by natural sinks in the Union to attain the 2030 greenhouse gas emission reduction target as laid down in Regulation (EU) 2021/1119^[3], in line with the Union's climate and environment objectives, whilst ensuring a just transition that leaves no one behind;' (EU, 2022). For the purposes of the 8th EAP monitoring framework, this indicator assesses specifically whether the EU will 'increase net GHG removals by carbon sinks from the LULUCF sector to -310 million tonnes CO₂ equivalent by 2030' (EC, 2022).

Accuracy and uncertainties

No uncertainties have been specified.

Data sources and providers

- National emissions reported to the UNFCCC and to the EU Greenhouse Gas Monitoring Mechanism, October 2023, European Environment Agency (EEA)
- Member States' greenhouse gas (GHG) emission projections, 2023, European Environment Agency (EEA)

✓ Metadata

DPSIR

State

Topics

Tags

#CLIM057 #8th EAP #Land use #LULUCF #Land use change #Trends and projections

Temporal coverage

1990-2040

Geographic coverage

Austria Belgium Bulgaria Croatia Cyprus Czechia Denmark Estonia Finland France Germany Greece Hungary Ireland Latvia Italy Lithuania Luxembourg Malta Netherlands Poland Portugal Romania Slovakia Slovenia Spain Sweden

Typology

Policy-effectiveness indicator (Type D)

UN SDGs

Climate action

Unit of measure

Million tonnes of CO₂ equivalent (Mt CO₂e)

Frequency of dissemination

Once a year

Contact

info@eea.europa.eu

References and footnotes

- 1. EC, 2021, 'A European Green Deal: Striving to be the first climate-neutral continent', *European Commission* (https://ec.europa.eu/info/strategy/priorities-2019-2024/european-green-deal_en) accessed November 11, 2021.
- 2. EU, 2023, Regulation (EU) 2023/839 of the European Parliament and of the Council of 19 April 2023 amending Regulation (EU) 2018/841 as regards the scope, simplifying the reporting and compliance rules, and setting out the targets of the Member States for 2030, and Regulation (EU) 2018/1999 as regards improvement in monitoring, reporting, tracking of progress and review

3. EU, 2021, Regulation (EU) 2021/1119 of the European Parliament and of the Council of 30 June 2021 establishing the framework for achieving climate neutrality and amending Regulations (EC) No 401/2009 and (EU) 2018/1999 ('European Climate Law'), OJ L 243, 9.7.2021, p. 1-17., Regulation (EU) 2021/1119