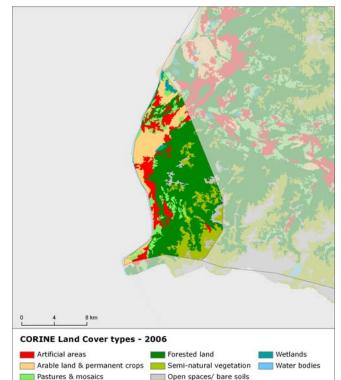
## Land cover 2006

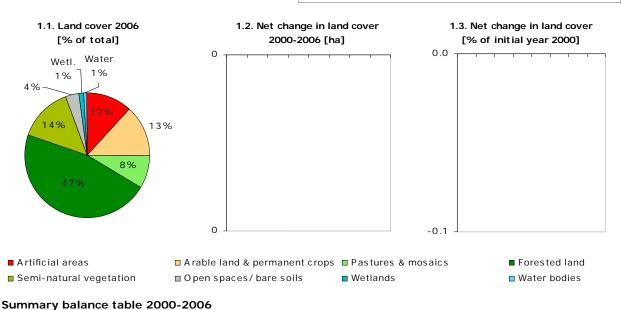
#### Overview of land cover & change 2000-2006

Liechtenstein with a size of about 160 qkm is located between Switzerland and Austria. Western part of the country is covered by mountainous landscape of the Alps, eastern and northern part is located in the valley of river Rhein. Most of the country area is covered by forests or semi-natural vegetation, agricultural and artificial surfaces are located mainly in the northern and eastern part of the country.

Within the period 2000-2006, there were no changes in land cover detected, identifiable using CLC change mapping.

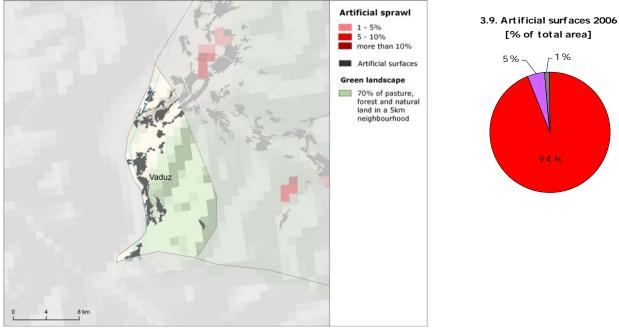


Note: The results presented here are based on a change analysis of 44 land cover types mapped consistently on a 1:100.000 scale across Europe over almost two decades 1990-2006 - see Corine land cover (CLC) programme for details. Number of years between CLC2000-CLC2006 data for Liechtenstein: 6



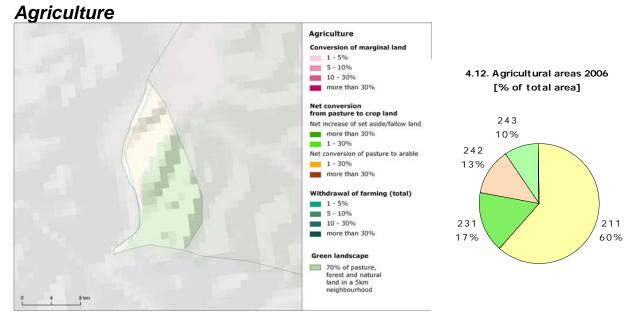
#### [hundreds ha] Artificial areas Forested land Open spaces/ **Mater bodies** Semi-natural vegetation TOTAL Š bare soils Wetlands Pastures mosaics Land cover 2000 19 20 13 73 22 6 2 1 156 Consumption of initial LC 0 0 0 0 0 0 0 0 0 Formation of new LC 0 0 0 0 0 0 0 0 0 0 Net Formation of LC 0 0 0 0 0 0 0 0 Net formation as % of initial year 0.0 0.0 0.0 0.0 0.0 0.0 0.0 0.0 Total turnover of LC 0 0 0 0 0 0 0 0 0 0.0 0.0 0.0 0.0 0.0 0.0 0.0 Total turnover as % of initial year 0.0 0.0 Land cover 2006 19 20 13 73 22 6 2 1 156

# Artificial areas



#### **Artificial areas**

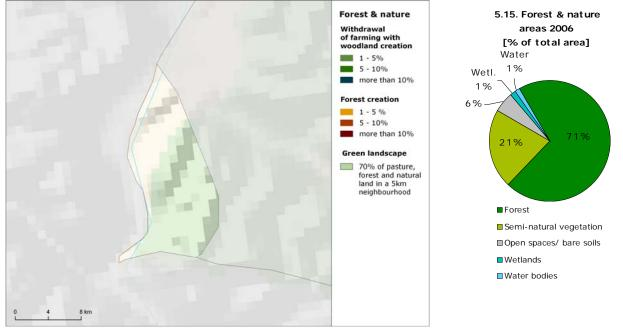
Artificial surfaces in Liechtenstein consist mostly of residential structures, with only low share of commercial/industrial units and mine/dump sites.



## Agriculture

Arable land is the dominant agricultural class in Liechtenstein, the rest of agricultural areas is composed of pastures, complex cultivation patterns and agricultural land with significant areas of natural vegetation.

## Forest & nature



#### Forest and nature

Forested areas are the predominant (71% share on total natural land cover) represented mostly by coniferous or mixed forest. The rest of natural land is covered mainly by natural grasslands or sparsely vegetated areas.

Annex: Land cover flows and trends